14Th Annual WRF Users' Workshop, Boulder, CO, June 24-28, 2013

GSI Data Assimilation System Support and Testing Activities: 2013 Annual Update

Hui Shao¹, Ming Hu², Chunhua Zhou¹, Kathryn Newman¹, Mrinal K. Biswas¹, Don Stark¹, Ligia Bernardet², Mingjing Tong³, and John Derber³

¹National Center for Atmospheric Research (NCAR) Research Applications Laboratory(RAL)
²National Oceanic and Atmospheric Administration (NOAA) Earth System Research Laboratory (ESRL)
³National Centers for Environmental Prediction (NCEP) Environmental Modeling Center (EMC)

Special Acknowledgement: AFWA, NOAA/OAR, HFIP, NCAR, and NSF

Developmental Testbed Center

Gridpoint Statistical Interpolation (GSI)

- Techniques:
 - 3D-Var
 - 4D-Var, EnsVar
 - Hybrid
- Models:
 - GFS, GEOS
 - WRF-NMM, ARW, NMM-B

• Distributed development:

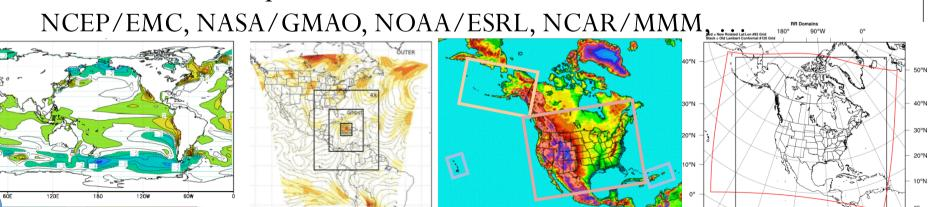
Currently in operations

Global DA:

- ✓ Global Forecasting System (GFS)
- ✓ NASA Goddard Earth Observing System (GEOS) Regional DA (WRF-NMM, NMM-B, ARW):
- ✓ North America Mesoscale (NAM) Model
- ✓ Hurricane WRF (HWRF)
- ✓ RAPid Refresh (RAP)
- ✓ AFWA forecasting and data assimilation system Analysis system:
- ✓ Real Time Mesoscale Analysis (RTMA) system

135°W

✓ GFS reanalysis system



52 GSI Users Webpage: www.dtcenter.org/com-GSI/users/ 💀 Google M NOAA | ESRL | GSD NCAR | RAL Reference DTC home Testing & Community Verification Visitor Events Configurations Codes Evaluation Program Search UCAR advanced Community Gridpoint Statistical Interpolation | DTC You are here: DTC . Community GSI Users Page **Community Gridpoint Statistical Interpolation System** Home Events Terms of Use Welcome to the users page for the Community Gridpoint Statistical 2013 GSI Tutorial and GSI Interpolation (GSI) system. The community GSI system is a variational data Overview 08.05.2013 to 08.08.2013 assimilation system, designed to be flexible, state-of-art, and run efficiently on Location: NOAA Center for Weather and Climate Prediction 5830 University Research Court College User Support various parallel computing platforms. The GSI system is in the public domain Park, Maryland 20740 and is freely available for community use. Download Announcements Documentation The Developmental Testbed Center (DTC) currently maintains and supports a community version of the GSI system (now at Version 3.1). The testing and Release V3.4a of the HWRF system Tutorial support of this GSI system at the DTC currently focuses on limited area 08.29.2012 Related Links numerical weather prediction (NWP) applications coupled with the Weather Research and Forecasting (WRF) Model , but this sytem may be applied to GFDL vortex tracker V3.4a community code global forecast applications as well as other modelling systems. Release 08.29.2012 The GSI version 3.1 is primarily a three-dimensional variational (3D-Var) WRF v3.5 Release system with modules developed for advanced features. Usage of some of 04.18.2013 these GSI advanced features is listed as follows: UPP v2.1 Release Coupled with forecast models and their adjoint models, GSI can be 04.19.2013 turned into a four-dimensional variational (4D-Var) system. Combined with an ensemble system, this version of GSI can be used in METv4.1 Release a hybrid ensemble-variational data assimilation system. One of an 05.22.2013 operational example of such a capability is current NCEP's global data assimilation system (GDAS), implemented in Spring, 2012. GSI Announcements GSI features capabilities for observation sensitivity calculation. Coupled NEW GSI Version 3.2 Beta Release with its global model, this feature has been used by NASA for its 06.14.2013 - The current Beta release of GSI. operational data impact study. 3 The observation operators in GSI can be used in an ensemble data NEW 2013 Joint DTC-EMC-JCSDA GSI Workshop

GSI V3.2 Annual Release

Beta release available NOW at <u>http://www.dtcenter.org/com-GSI/users/</u> Official release in July 2013: Update users guide (new chapter on RTMA), further code tests

New Features:

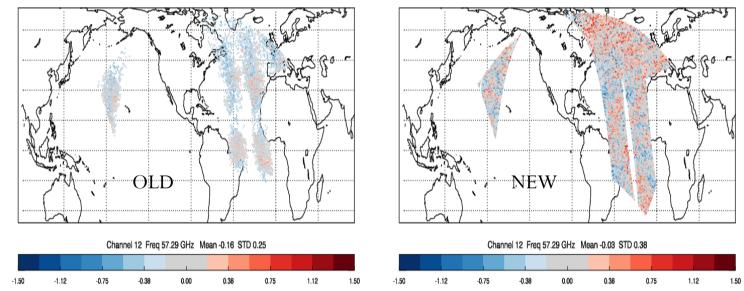
- New regional radiance bias correction scheme
- BUFRlib update, no bite endian dependency
- Dual-resolution option added to GSI-hybrid regional option
- Adjoint check for the observation operators (complement existing check in coding)
- Satinfo format changed
- Code updated for better portability on Linux platforms (operational)
- Gfortran

Observations:

- TDR data assimilation
- CrIS data assimilation
- New VAD wind generation

New regional radiance bias correction scheme

- Use global-regional blended vertical coordinate to obtain better vertical resolution in stratosphere and extend bias correction up to 0.3 hPa
- Use bias correction estimation from GFS beyond the model top
- Use ozone profiles from GFS



- More data assimilated in the upper troposphere and stratosphere
- Cost function for minimization greatly reduced for IR instruments
 - (Courtesy from Emily Liu, NCEP/EMC)

	IASI	AIRS
OLD	0.62	0.60
	307743	176881
NEW	0.23	0.26
	382407	218753

Penalty Used Obs. Count

GSI V3.2 Annual Release (cont.)

Beta release available NOW at <u>http://www.dtcenter.org/com-GSI/users/</u> Official release in July 2013: Update users guide (new chapter on RTMA), further code tests

Application specific request:

- RAP:
 - Add soil temperature and moisture nudging based on the first level atmosphere analysis increments
 - METAR partial cloud in the cloud analysis
 - update the surface 2-m temperature based on the 1st level temperature analysis increment.
- 2D-var enhancement for RTMA implementation
 - Adds the option to use diurnal-dependent rejectlists for temperature and moisture observation, and direction-stratified accept lists for mesonet winds.
 - Adds cross-validation for visibility and gust
 - Adds a wind-direction based gross-error check to the 2DVar option
 - Removes, for the visibility analysis, the artificial escarpment in the (terrainmapped) background error covariances along the coastlines
 - Adds fog observations to the visibility analysis.
 - Improves the weak-constraint for the analysis of visibility, wind gust, and PBLH.

2013 Upcoming Events: the Week of GSI

- 2013 GSI Annual Tutorial, August 5-7 (Mon-Wed), College Park, MD
 - Onsite at the NOAA Center for Weather and Climate Prediction (NCWCP) for the first time!
 - Speakers from NCEP/EMC, NASA/GMAO, NCAR/MMM, U. of Maryland, NESDIS/JCSDA, NOAA/ESRL
 - Lectures: GSI basics (how to compile and run), specifics (radiance, background error, obs pre-processing), new topics (aerosol data, active sensor), advanced developers (GSI code structure)
 - Practical Sessions for GSIV3.2 (will be released in July)
- 2013 GSI Workshop, August 8 (Thur), College Park, MD : data assimilation research workshop. Free to public, remote access available, invited speakers. Agenda will be out in July.

Please register at http://www.dtcenter.org/com-GSI/users/ tutorials/2013.php

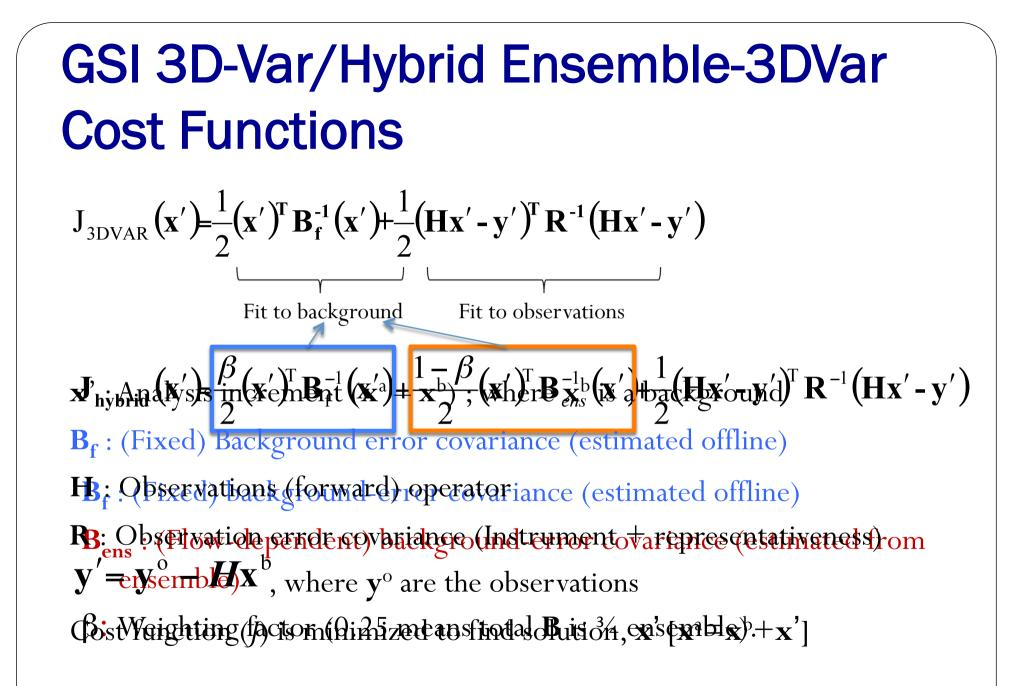


DTC Test & Evaluation Activities

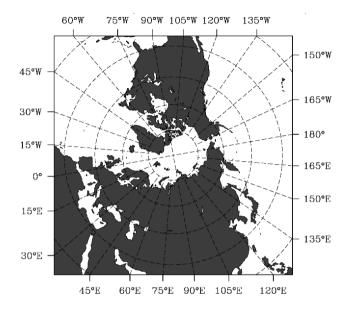
Activity Description	Tasks			
GSI (3D-Variational) baseline	• Background error (BE) impact & estimation methods			
tests for AFWA	Global Positioning System (GPS) Radio Occultation			
	(RO) data impact			
	Radiance channel selection			
	Model top configuration			
NCEP GSI-based hybrid	Cross co-variance examination			
variation-ensemble system	System/technique comparison			
for Hurricane WRF (HWRF)	Cycling scheme			
	• BE tuning			
	Radiance Data Assimilation			
	GPS RO data impact			
	Binary capability of the HWRF components (user			
	interface development)			
NCAR DART Ensemble Data	Microwave Humidity Sounder (MHS) radiance data			
System	assimilation and impact study			

* All DA tests were conducted in a functionally-similar environment

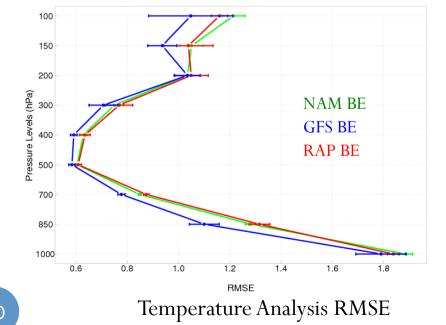
8

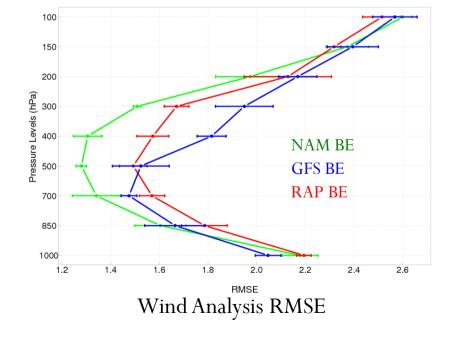


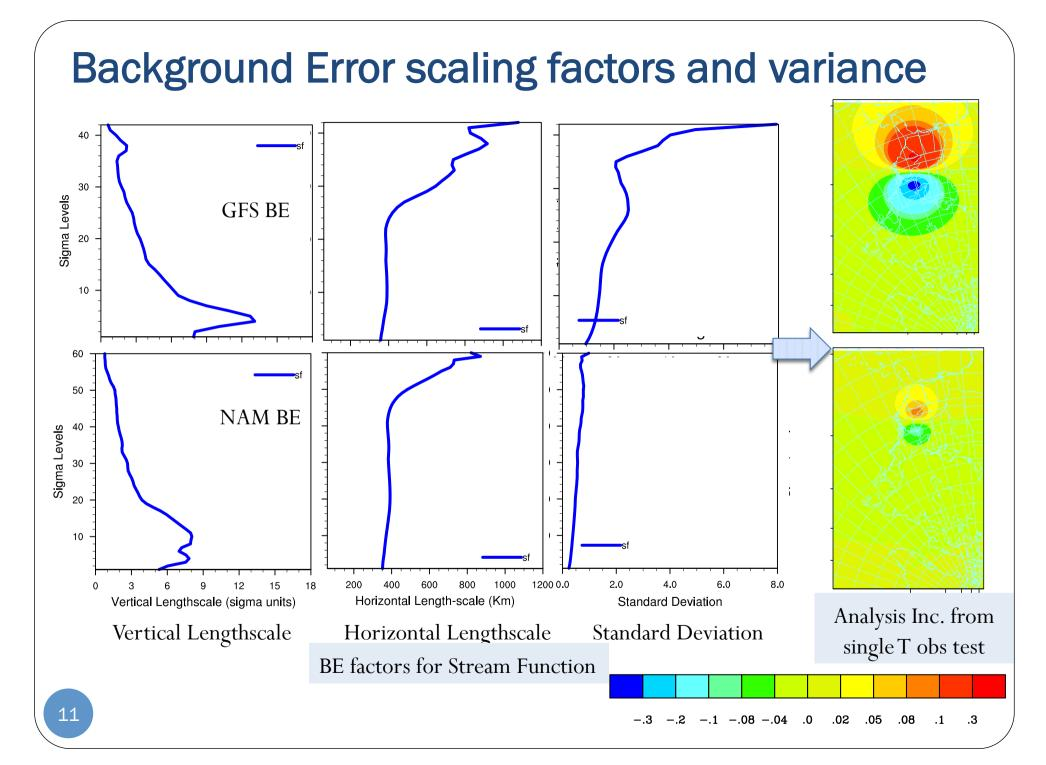
Static Background Errors Impacts



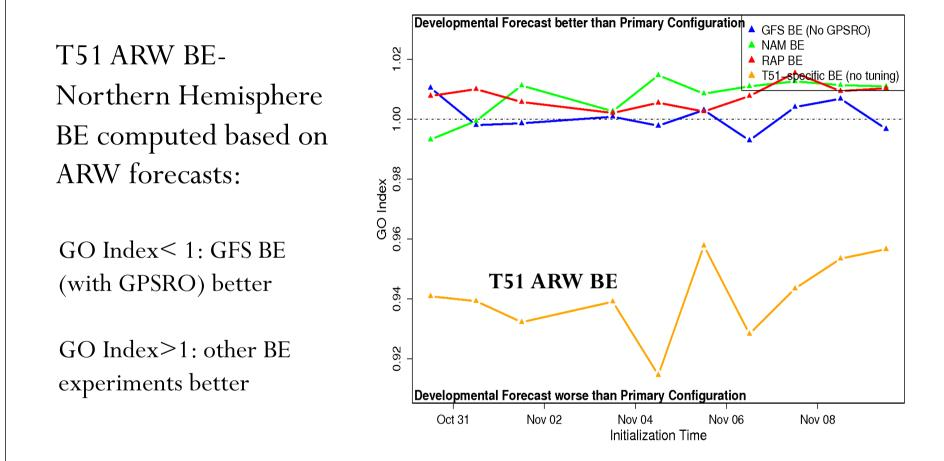
- ✓ NAM BE: Northern Hemisphere BE computed based on NCEP/North America Mesoscale System (NAM) forecasts.
- ✓ GFS BE: Global BE computed based on NCEP/ Global Forecasting System (GFS) forecasts.
- RAP BE: Global BE tuned for the NOAA/RAPid Refresh (RAP). combination of global/regional (*balance = GFS, Lengthscales/variance = NAM*)







Domain-Specific BE: Impacts



P10: GSI background error sensitivity for AFWA pre-operational implementation testing. Kathryn Newman, Ming Hu, and Hui Shao.

2012 HWRF Basin Scale T&E Configuration

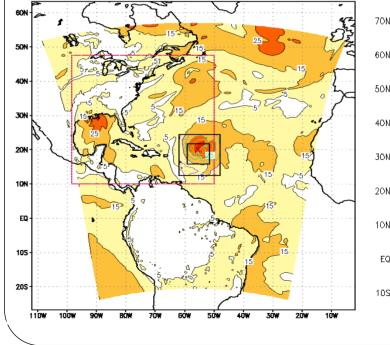
Operational HWRF config:

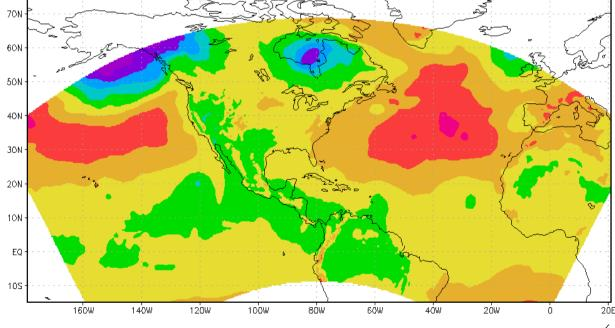
Horizontal grid spacing: 27, 9, 3 km

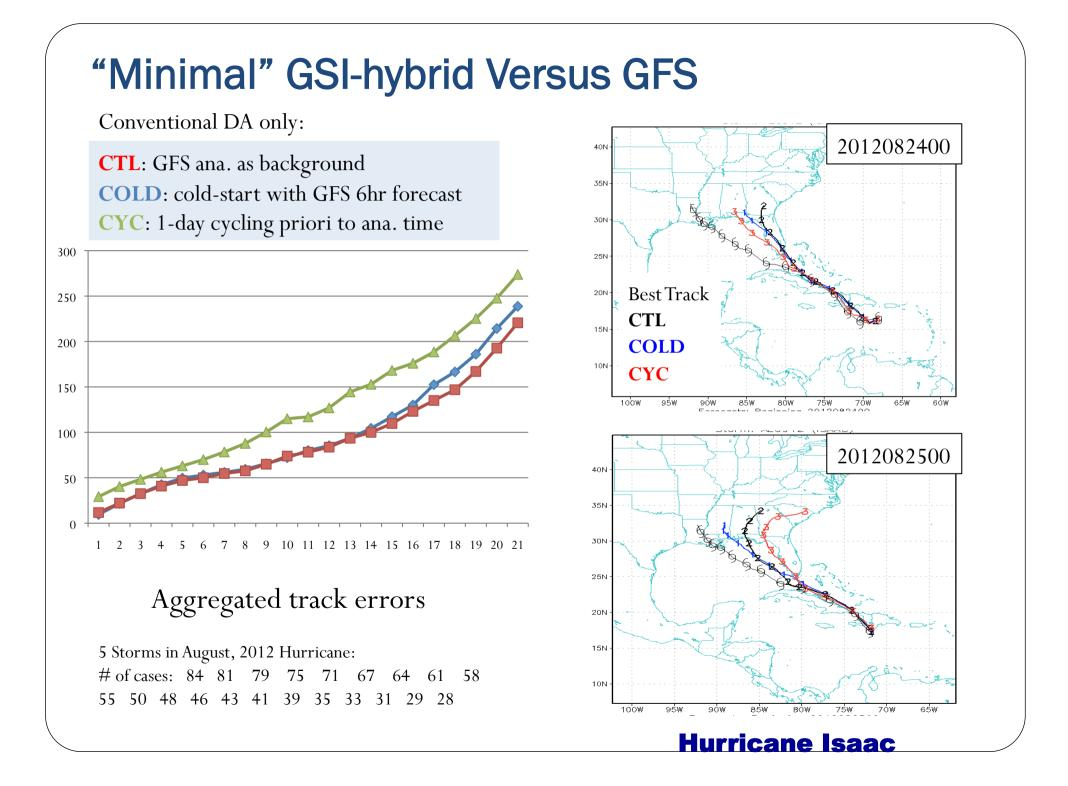
- Inner nests move to follow storm
- Domain location vary from run to run depending on storm location
- 42 vertical levels
- Model top 50 hPa

Exp. HWRF config:

- Horizontal grid spacing: 27 km
- No inner nests yet
- Domain is fixed
- 61vertical levels
- Model top 2 hPa
- GSI-hybrid using GFS ensembles
- w/o vortex reloc, coupled ocean, wave model

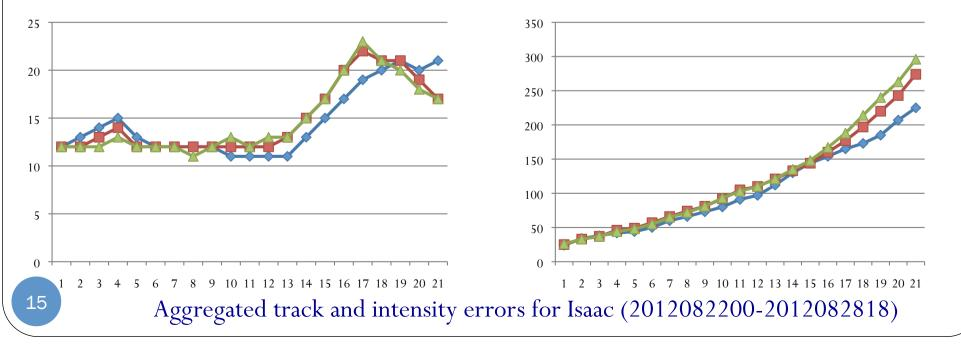




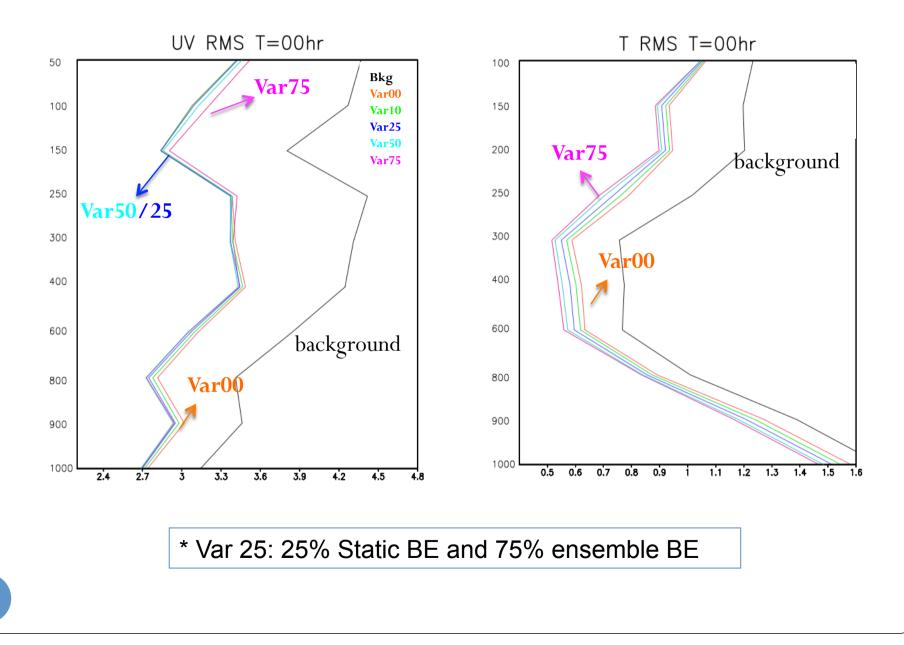


Background Error Tuning: Static BE variance

	Normalized scale factor for static BE variance				
anavinfo file	sf	vp	ps	t	q
hwrf_basinscale (basin)	0.2	0.2	0.3	0.7	0.2
ndas_netcdf (ndas)	1.0	1.0	0.5	0.7	0.7
nems_nmmb (nmmb)	0.28	0.28	0.3	0.7	0.1



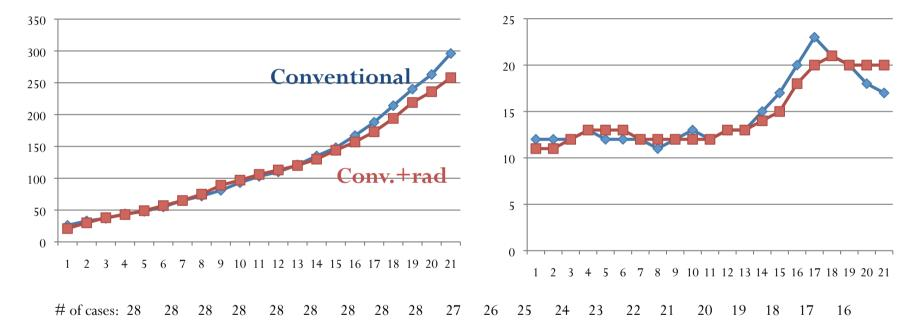
Isaac: Weighting of Static and Ensemble BE



Isaac: Radiance (clear-sky) vs Conventional DA

Aggregated track errors (AL092012, 2012082200-2012082818)

Aggregated intensity errors (AL092012, 2012082200-2012082818)



P9: Testing and evaluation of the GSI-Hybrid data assimilation and its applications for hurricane forecasts. Chunhua Zhou, Hui Shao, and Ligia Bernardet

Future Work

- GSI: code management, annual release, user support
- EnKF: code management
- Testing & Evaluation
 - GSI tests
 - Baseline tests. Next version of GSI versus v3.2
 - Regional background error generation and tuning
 - Surface data assimilation
 - GSI-hybrid tests for HWRF: set up based on HFIP DA milestones and in consultation with the HFIP team. Possible tests include (not limited to):
 - Examine the error representation, alternative ensemble products or ensemble parameters
 - Radiance data assimilation: new bias correction, cloudy radiance
 - Vortex scale data assimilation (moving nests)